



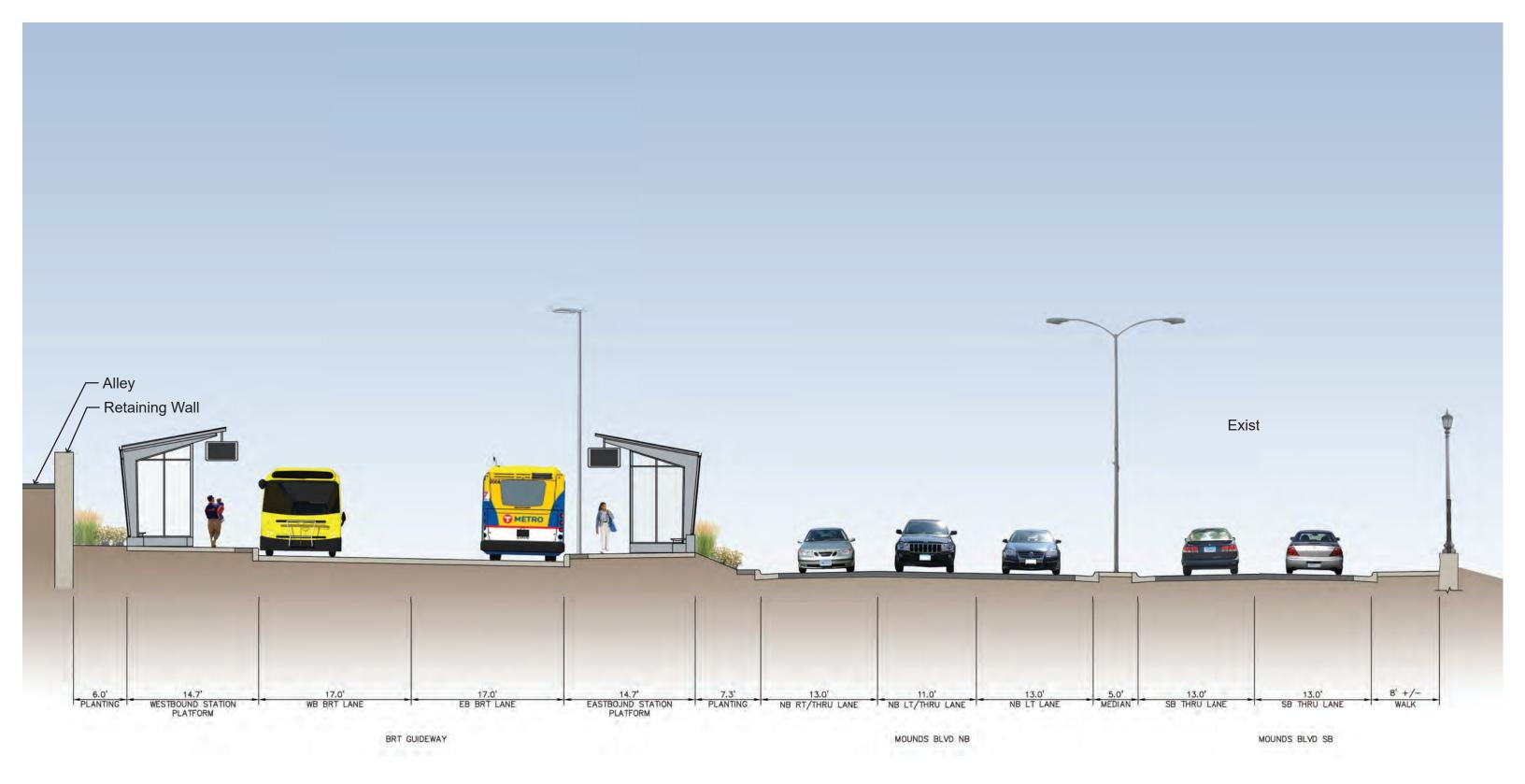




Section A-A







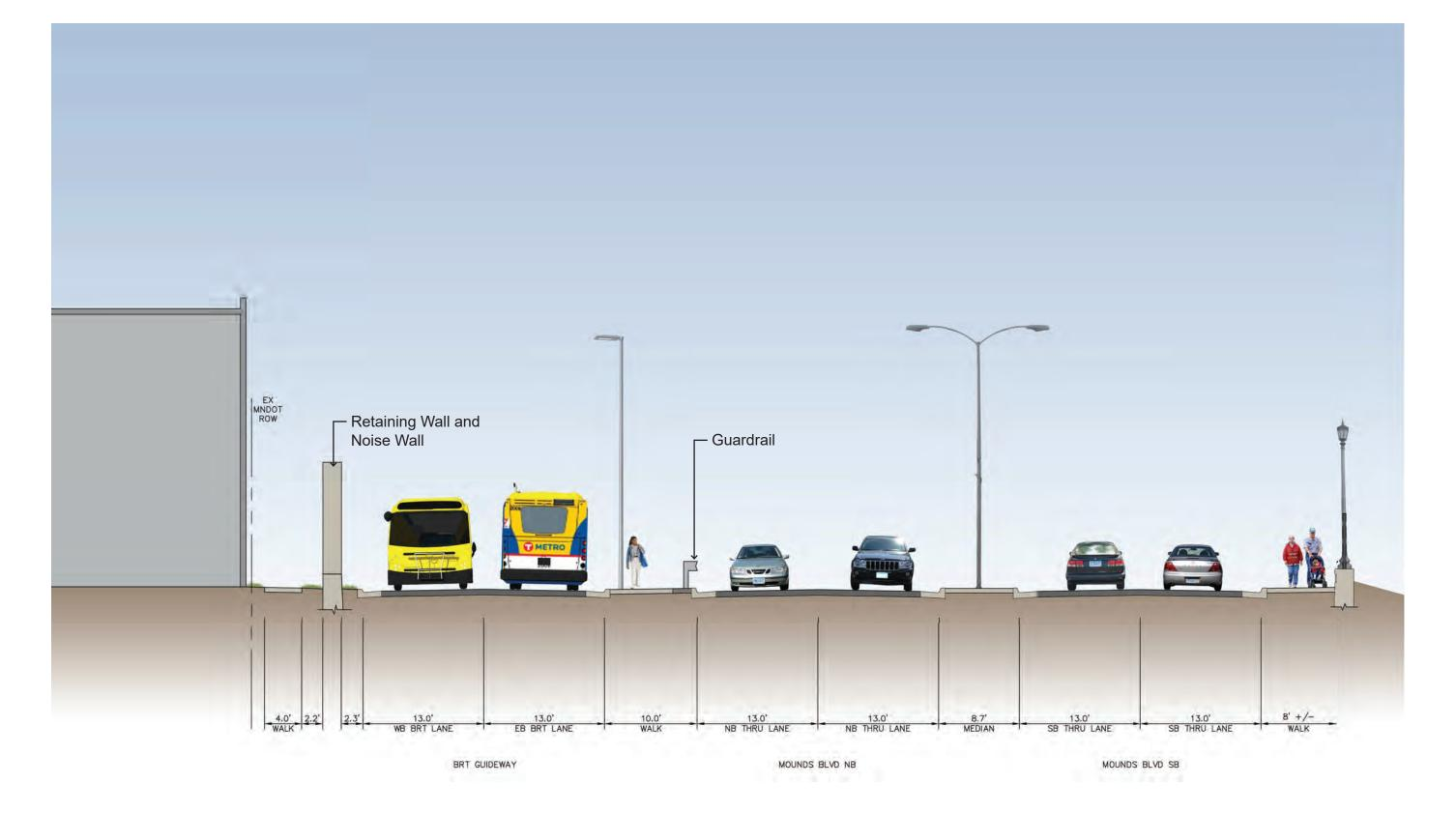












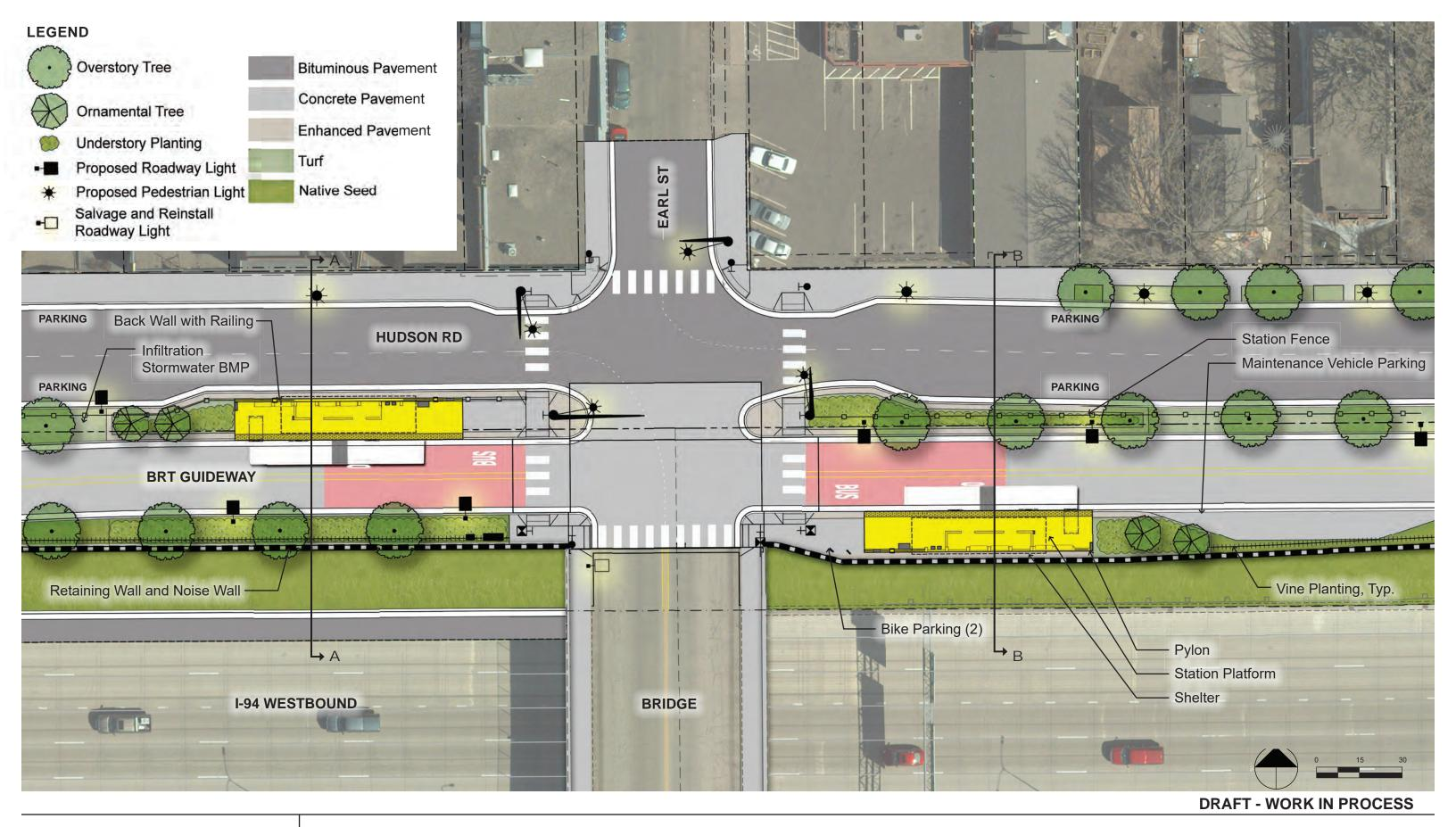










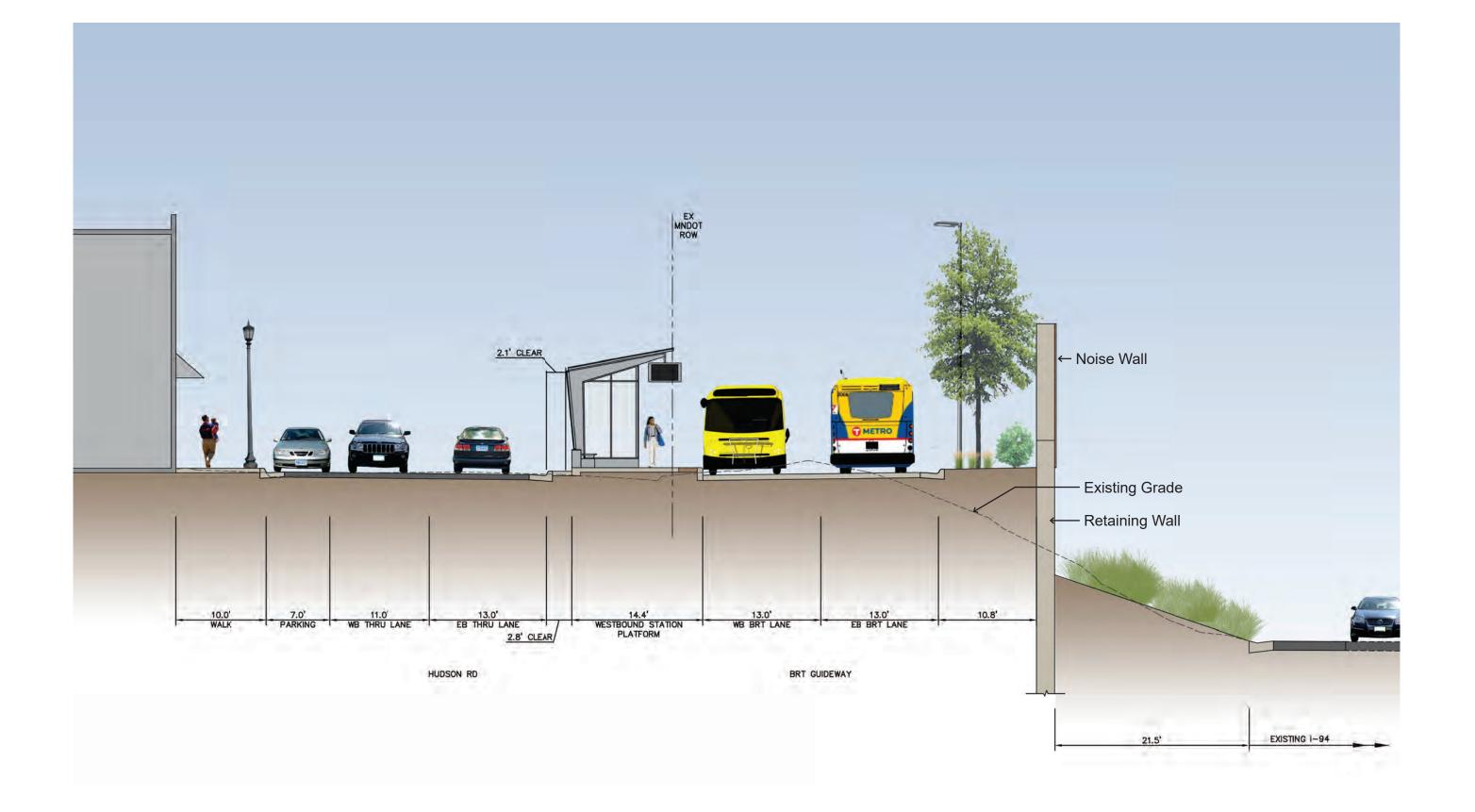




EARL STREET STATIONSite Plan







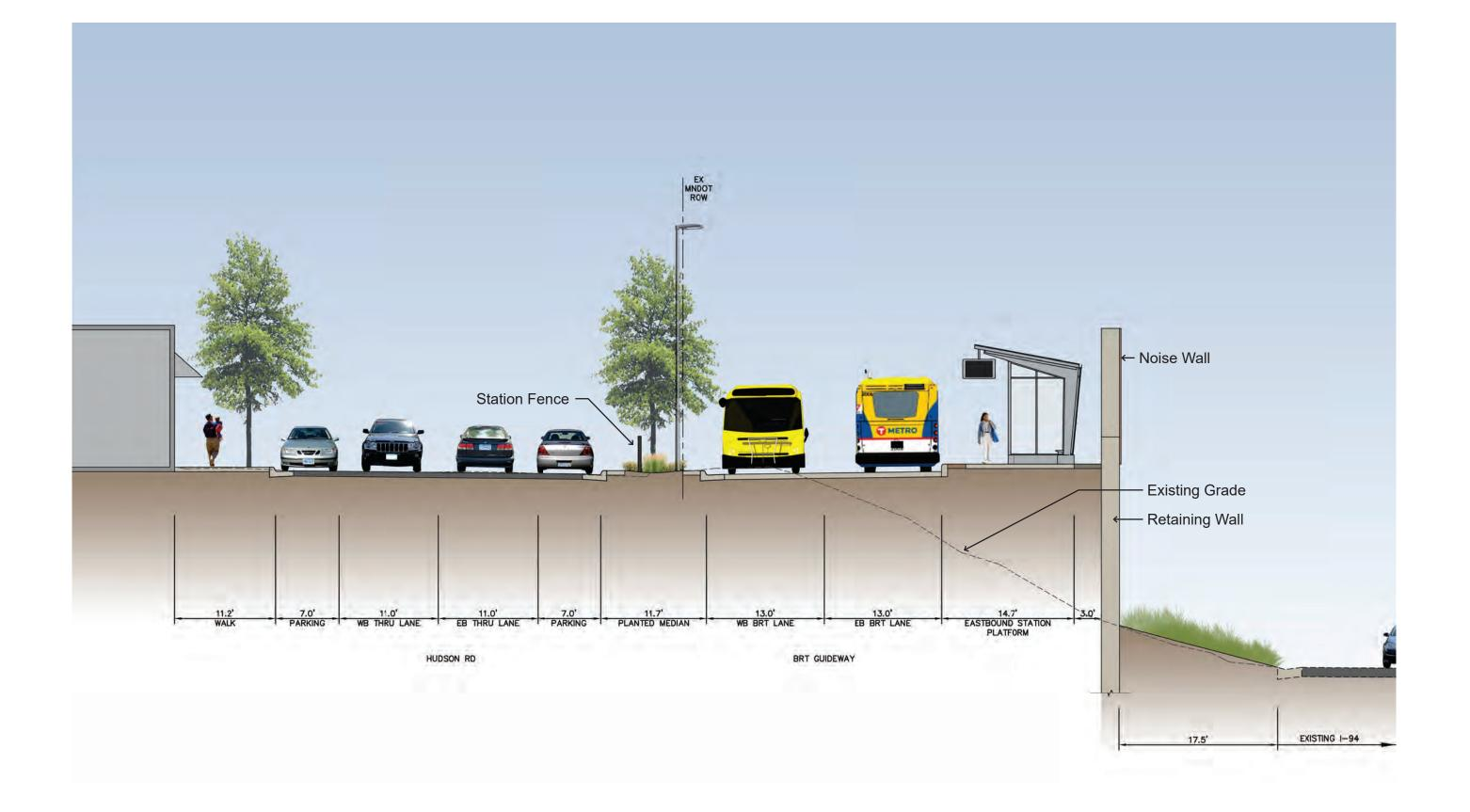




Section A-A















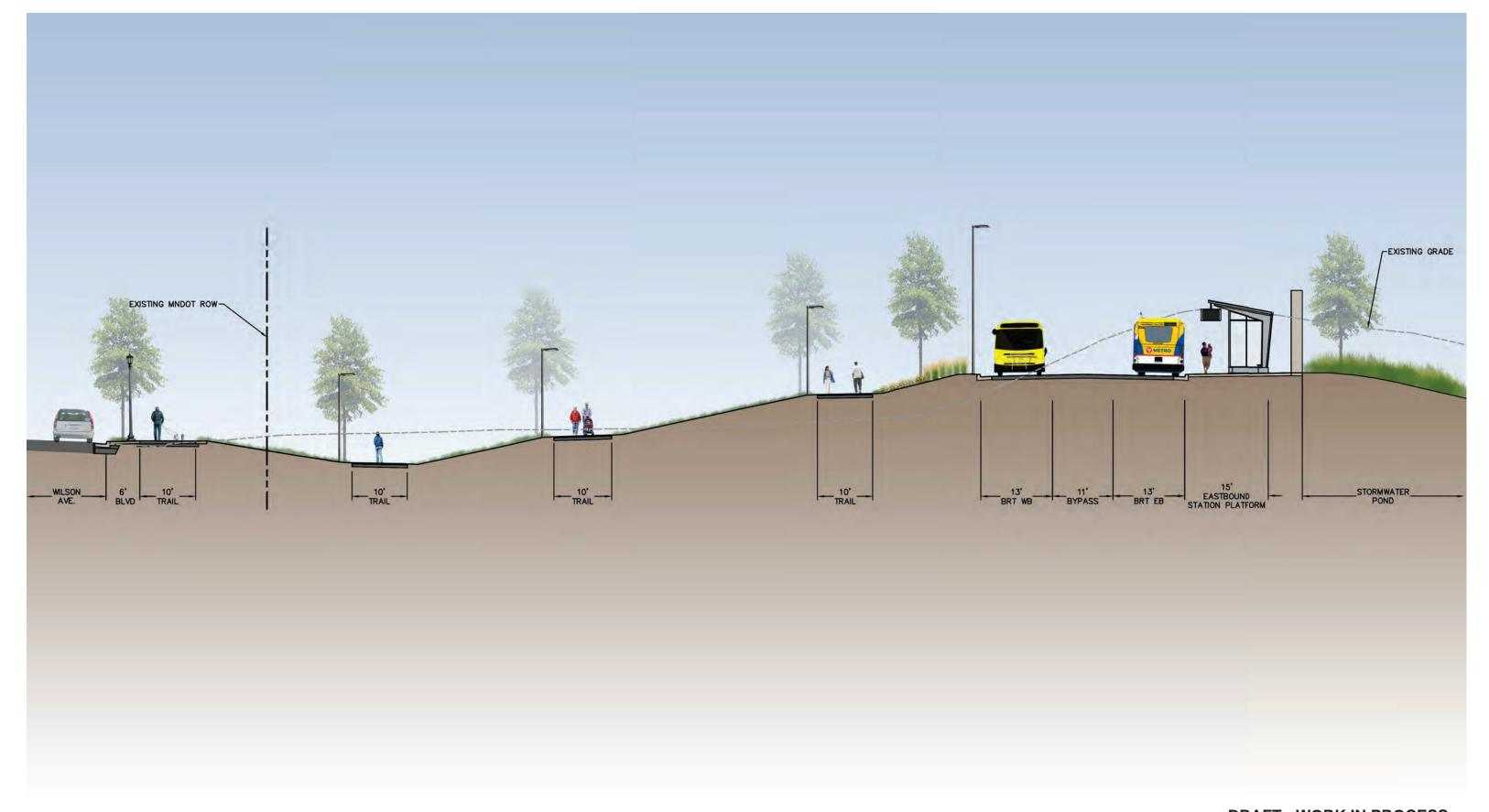




ETNA STREET STATIONSite Plan











Section A-A





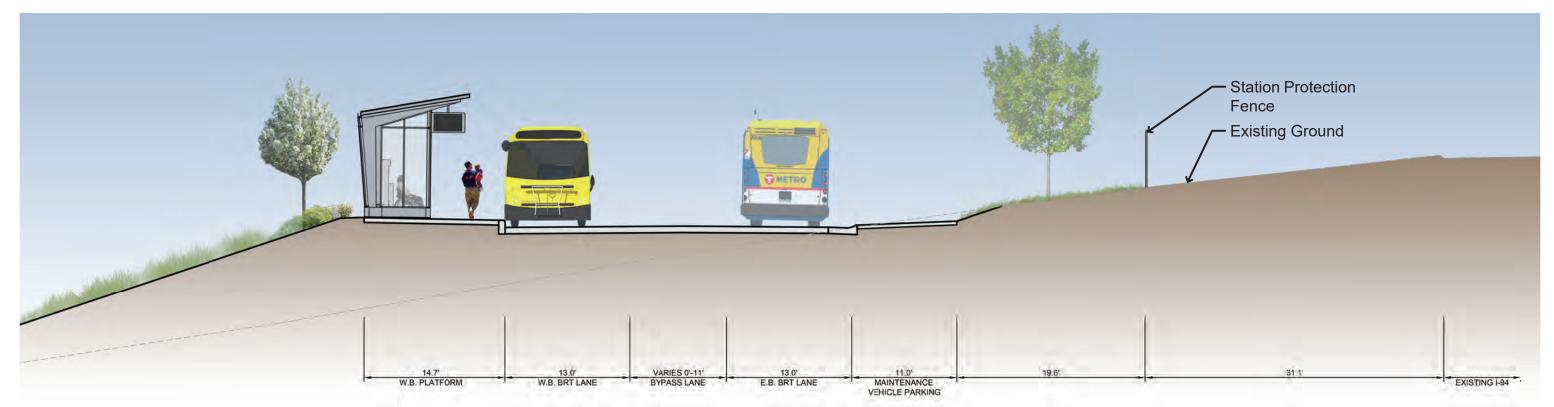




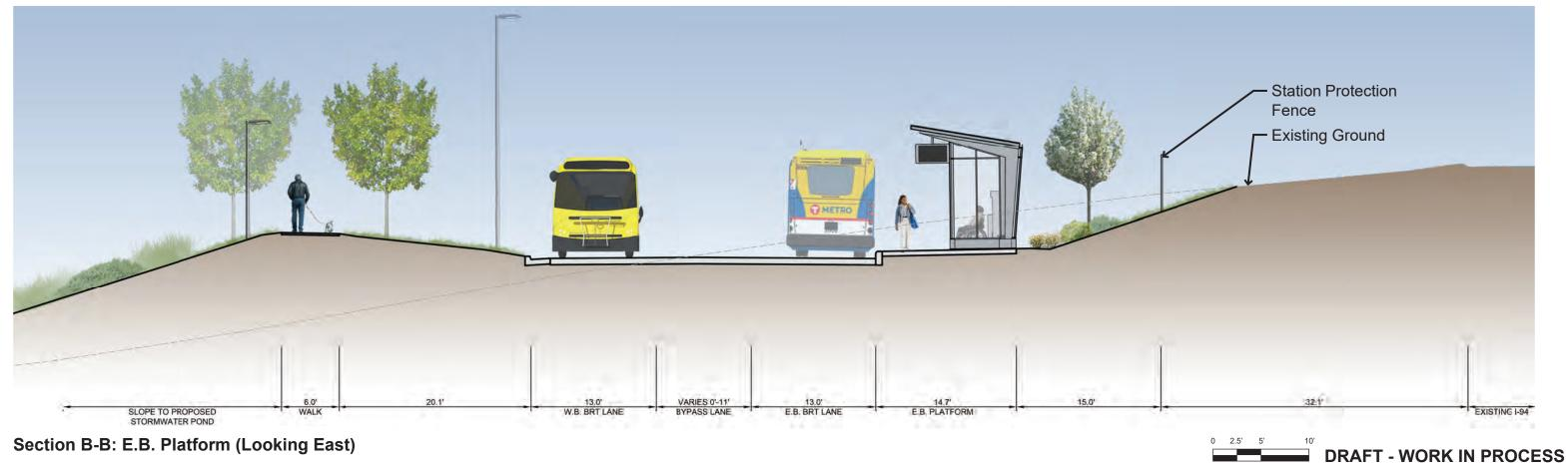
HAZEL STREET STATIONSite Plan







Section A-A: W.B. Platform (Looking East)



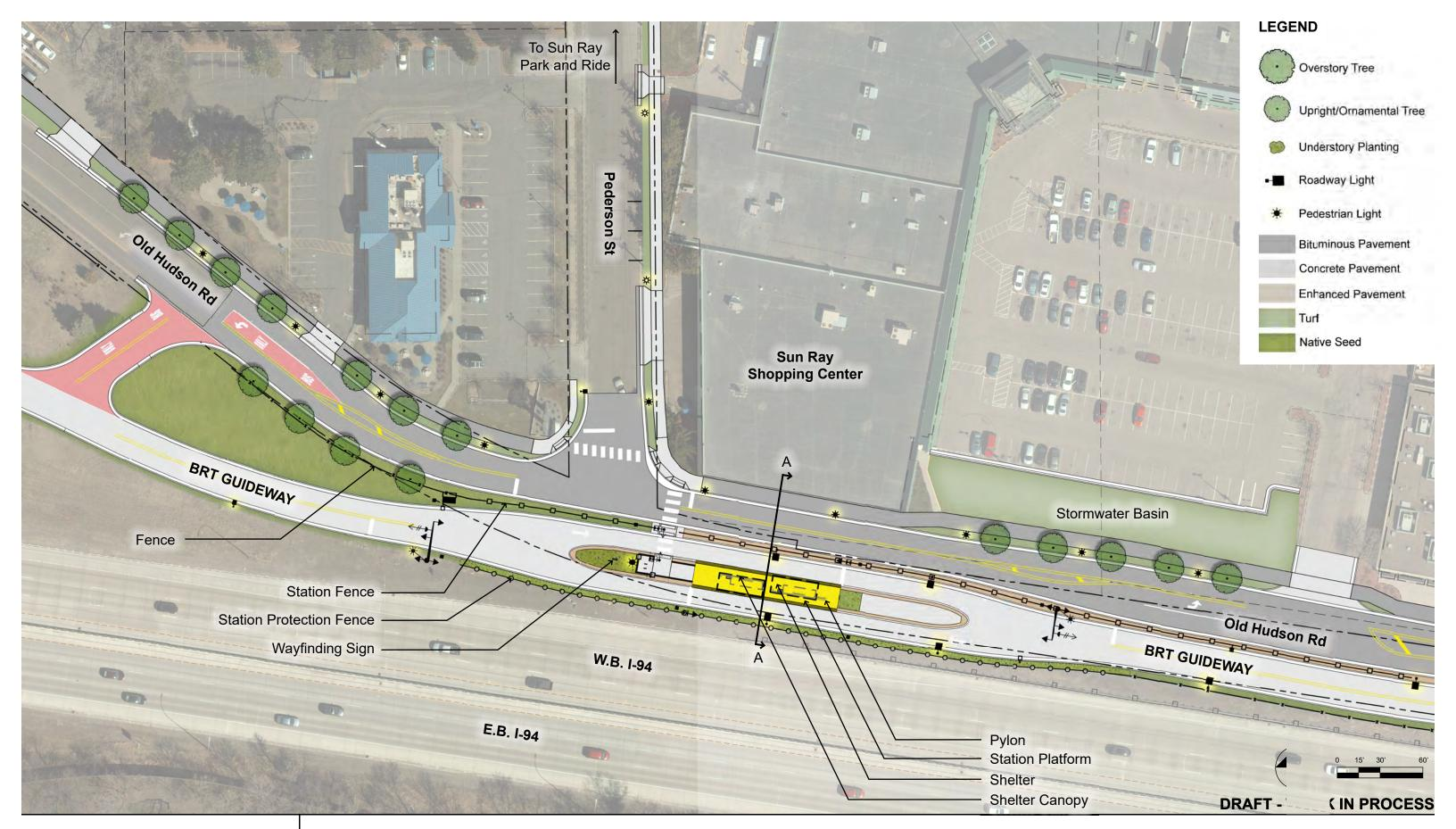




Hazel St Station Platform Sections





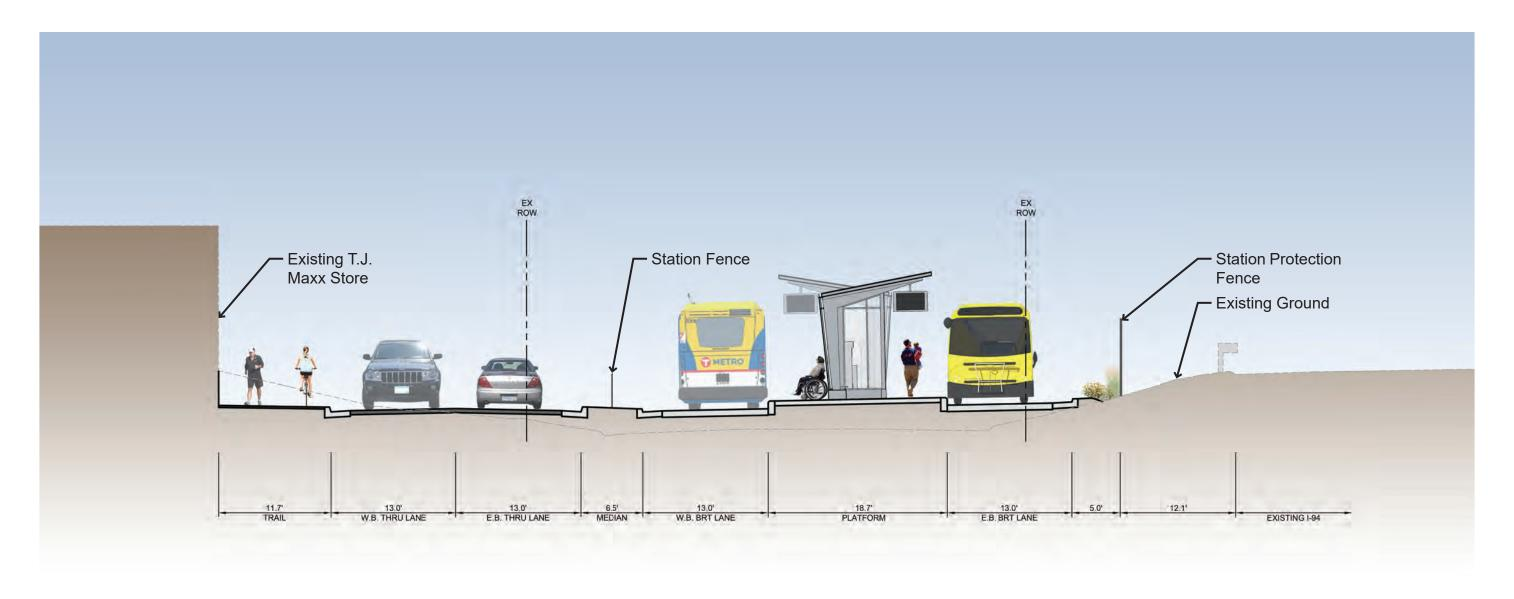




Sun Ray Station Site Plan







Section A-A: Looking East











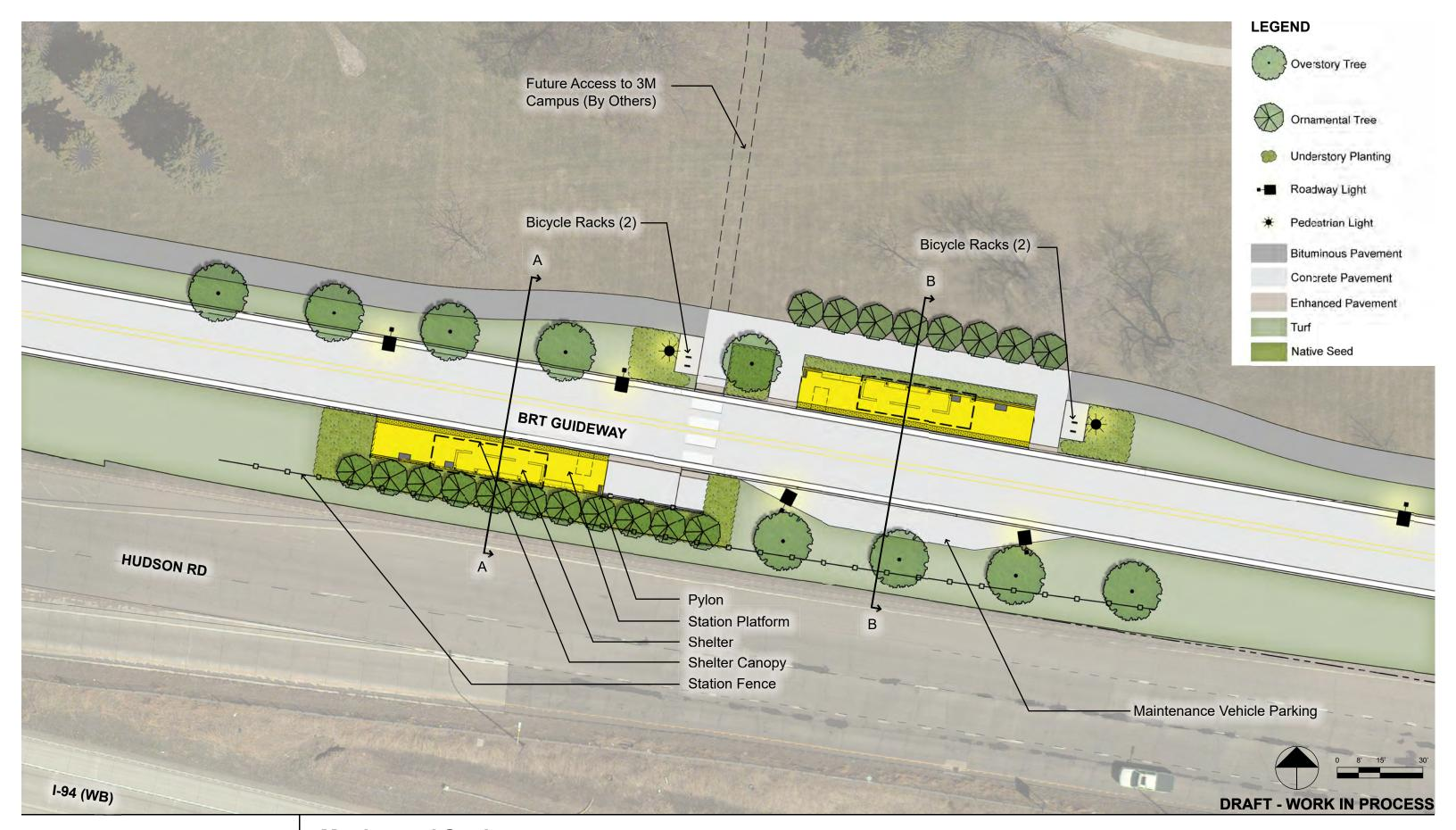




Sun Ray Park and Ride Site Plan





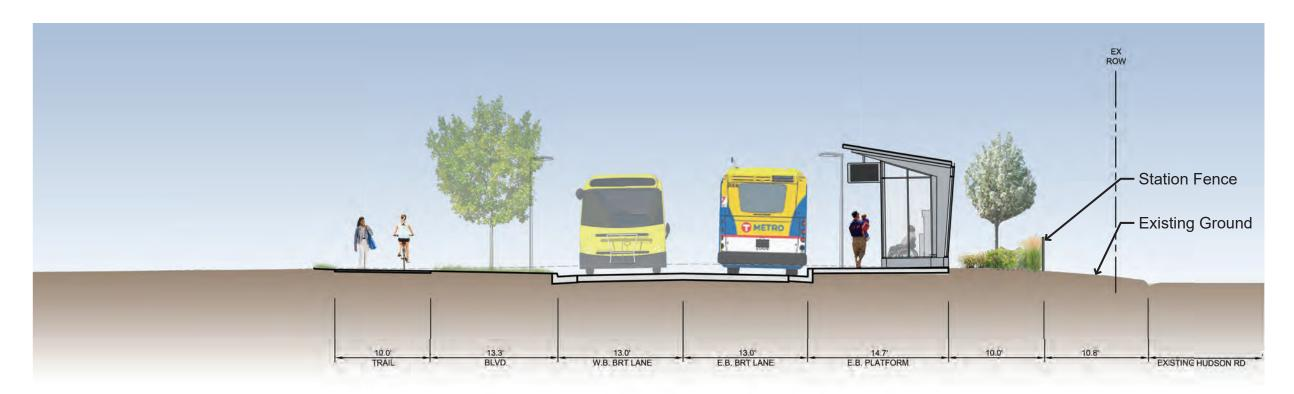




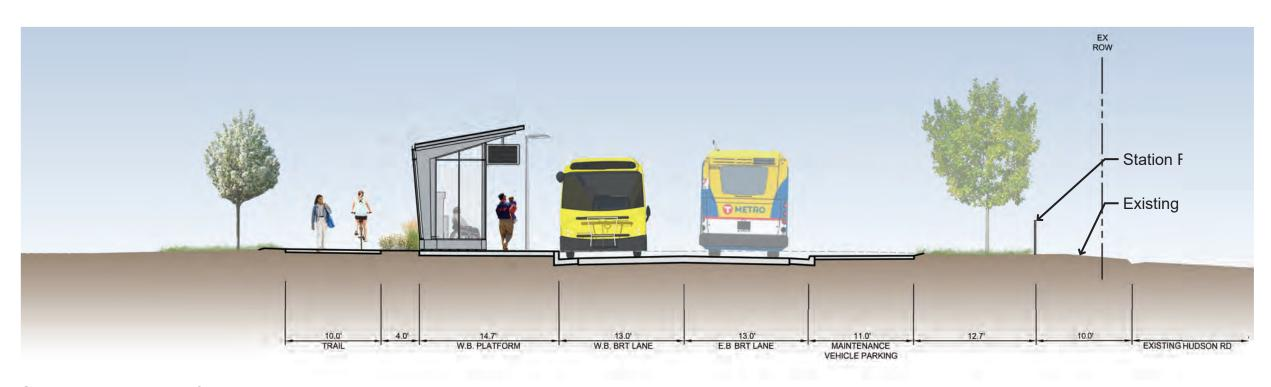








Section A-A: EB Platform (Looking East)



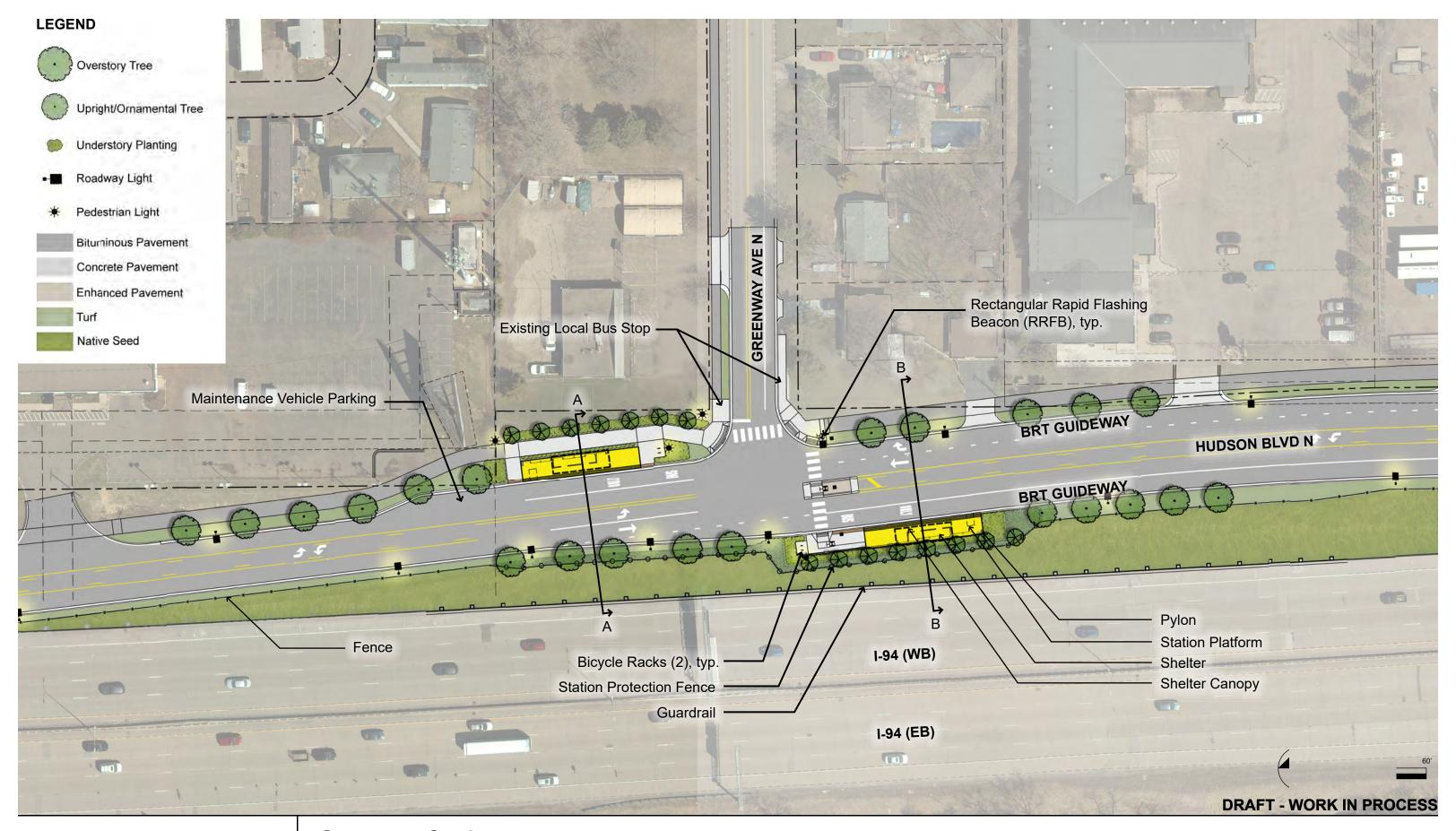
Section B-B: WB Platform (Looking East)



Maplewood Station Platform Sections





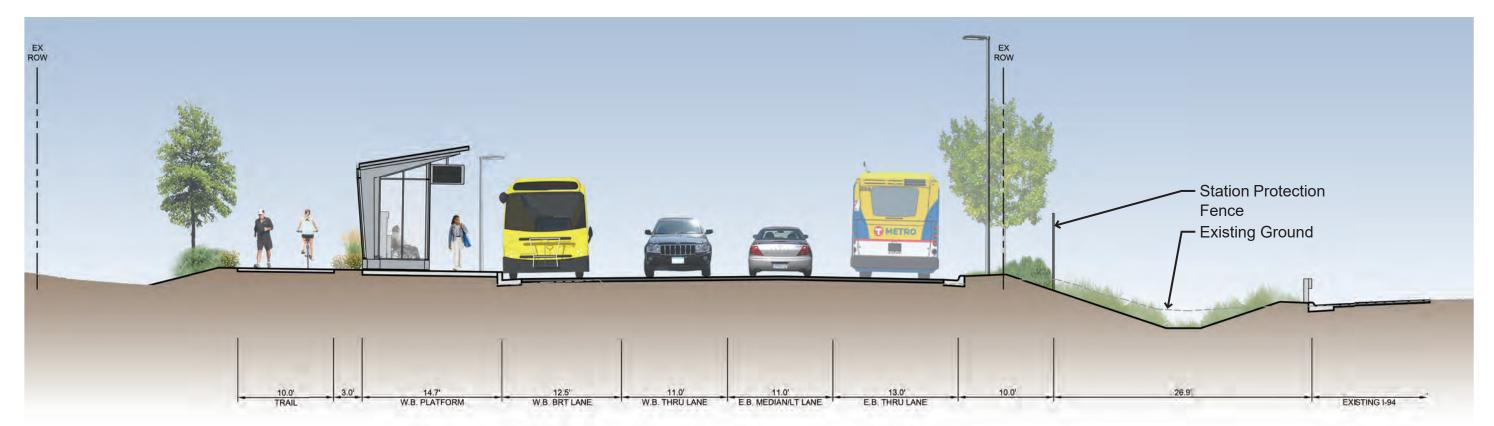




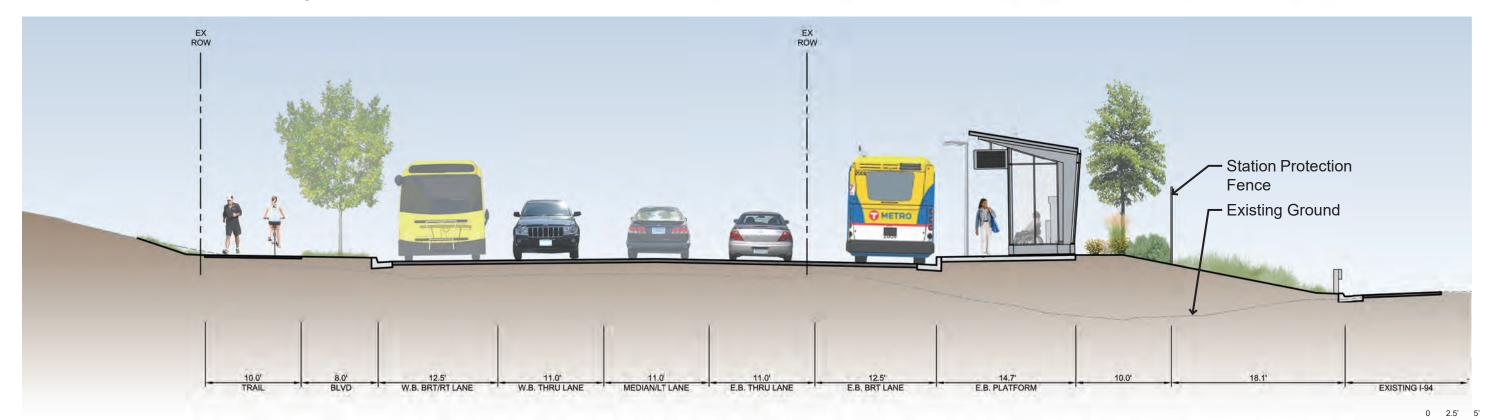








Section A-A: WB Platform (Looking East)



Section B-B: EB Platform (Looking East)

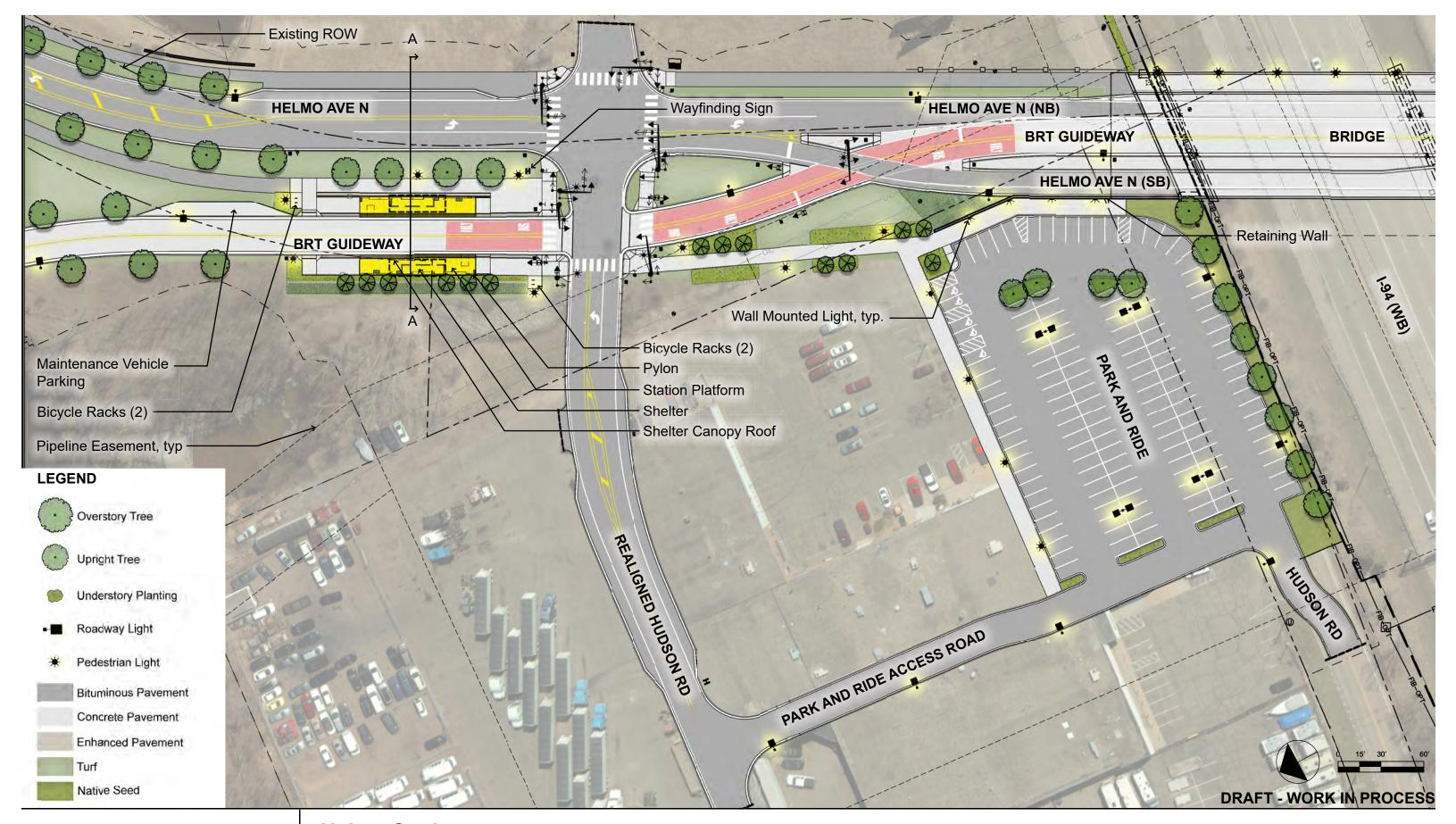
DRAFT - WORK IN PROCESS



Greenway Station Platform Sections





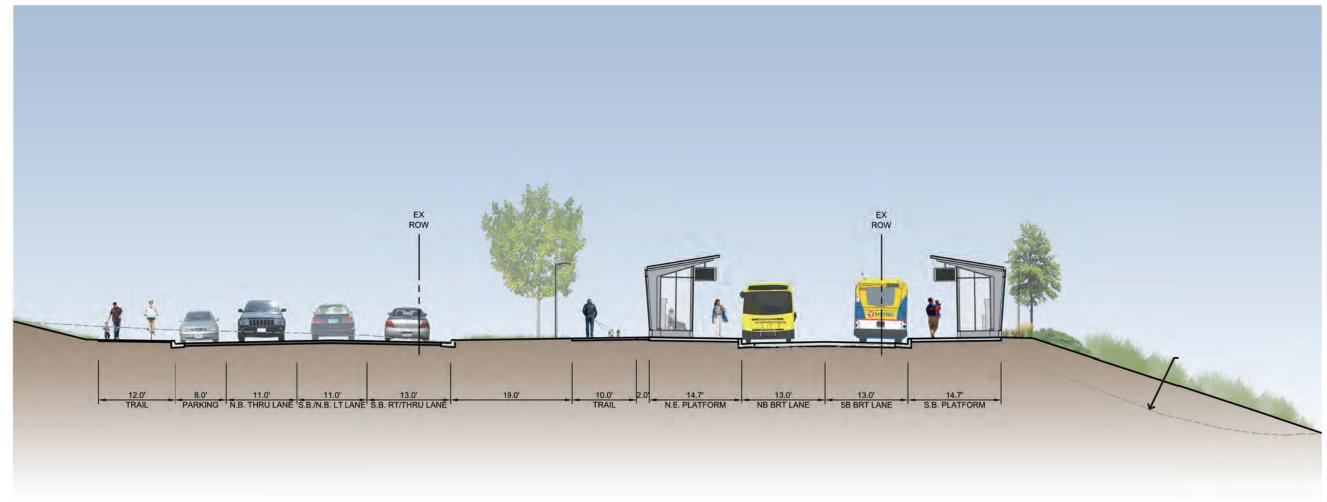




Helmo Station Site Plan







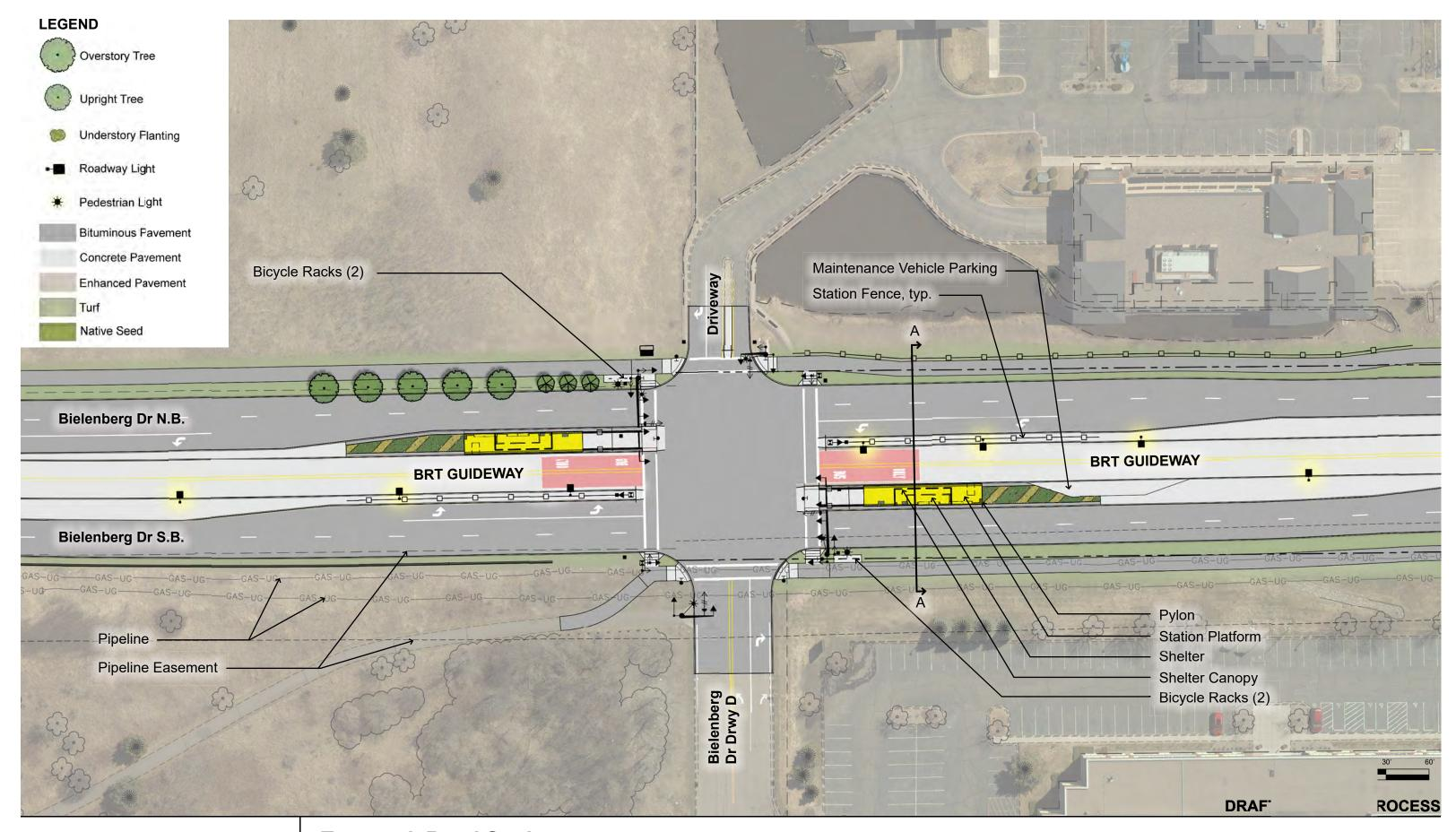
Section A-A (Looking South)









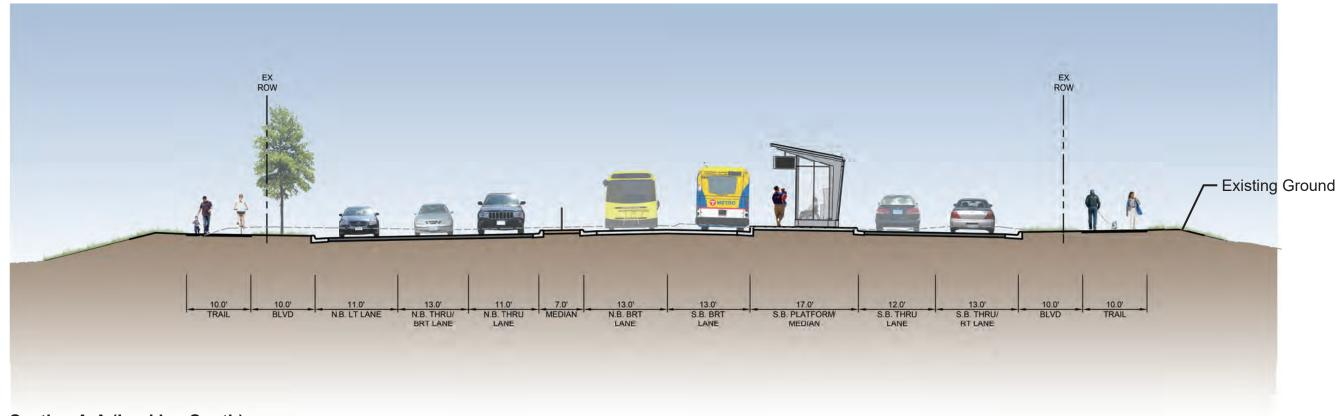




Tamarack Road Station Site Plan







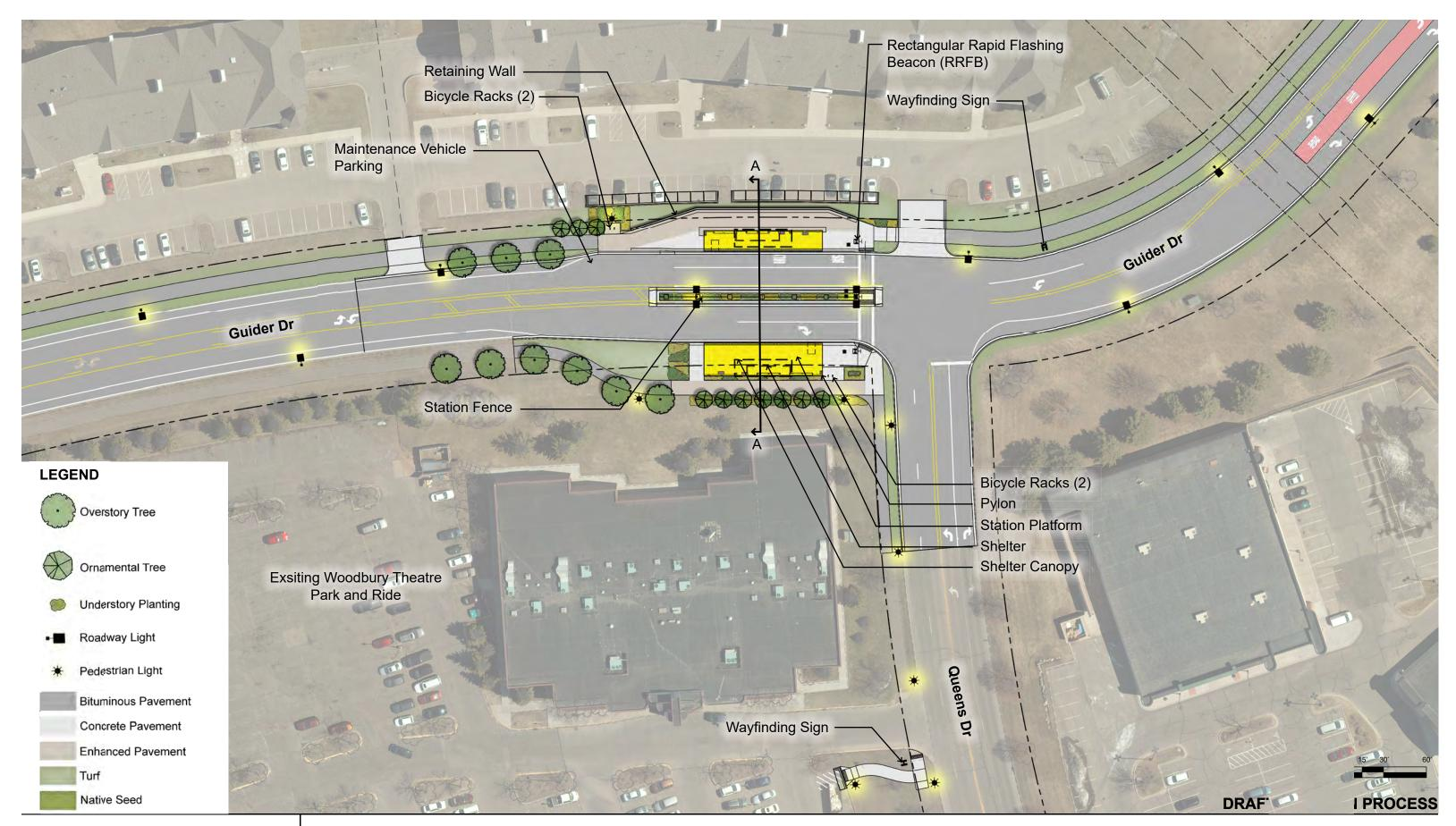
Section A-A (Looking South)









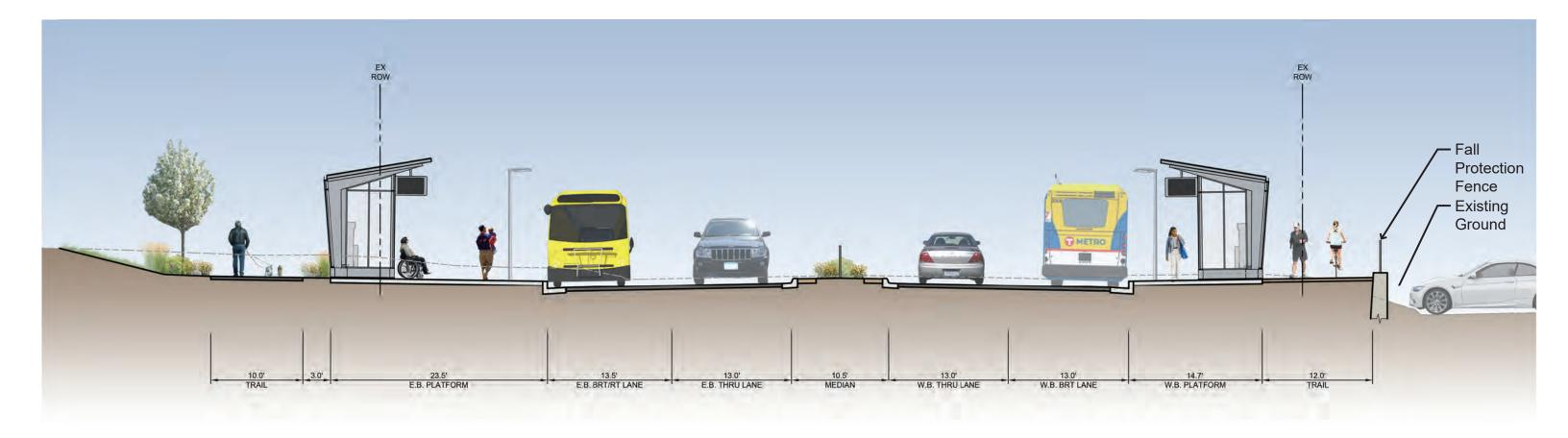




Woodbury Theatre Station Site Plan







Section A-A (Looking West)







