A Line (Snelling) Bus Rapid Transit

May 12, 2014 District Councils Joint Meeting

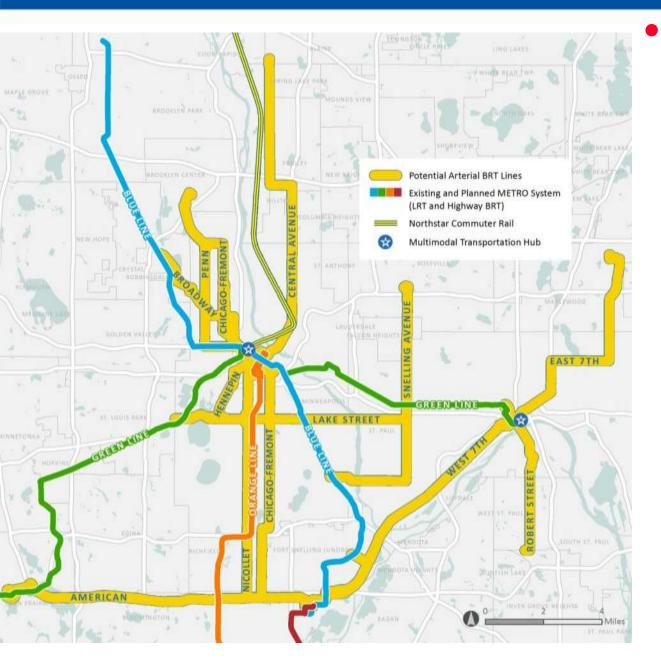




- Background
- Project Timeline
- Concept Plan Contents What's driving where stations are sited?
- Shelter Designs
- Process, Next Steps & How to Comment



12 corridors studied for arterial BRT



Arterial Transitway Corridors Study completed April 2012

- Developed
 Arterial BRT
 concept
- Prioritized
 corridors for
 near-term
 implementation
- Snelling (2015)
- West 7th (2016)



ALINE

- 9.7 miles, Rosedale to METRO Blue Line 46th Street Station
- 20 stations, roughly 1/2 mile apart
- Mix of services:
 - A Line every 10 minutes + Route 84 every 30 minutes
- 27% faster than local bus

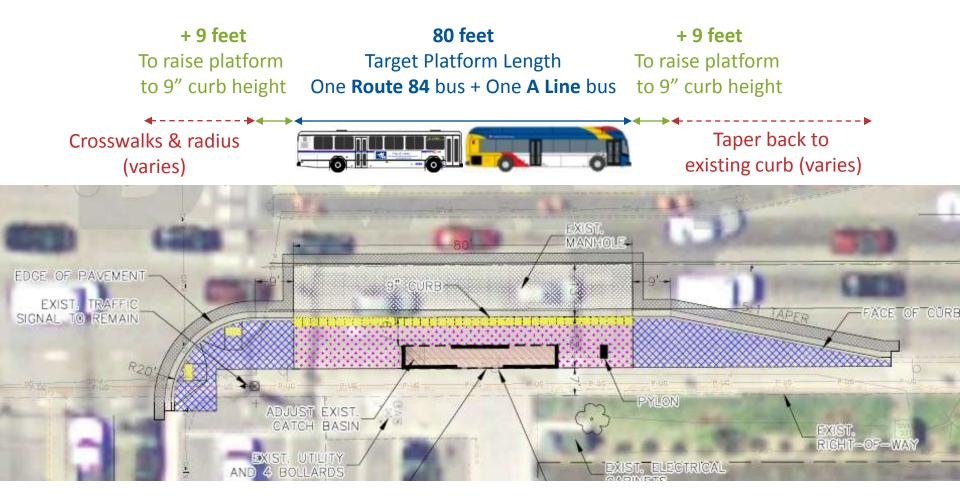


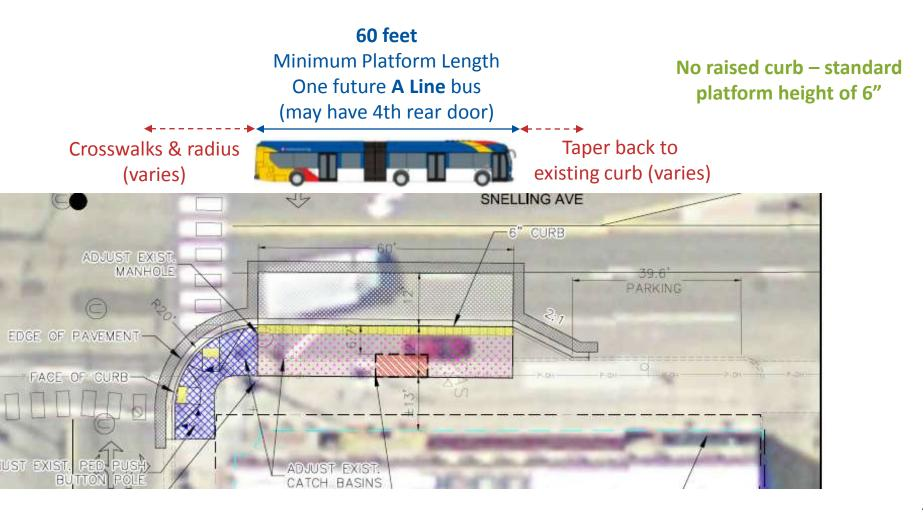
ALINE

- 2012-2013: Planning & Concept Design
- 2014: Preliminary & Final Design
 - Spring: Preliminary Design (we are here)
 - Summer: Metropolitan Council approves final project scope (recommended plan)
 - Summer/Fall: Final Design
- 2015: Construction
 - Coordinated with Snelling Avenuel resurfacing, I-94 bridge redeck, Ford Parkway reconstruction
- Late 2015: Open for Service



46th Street Station





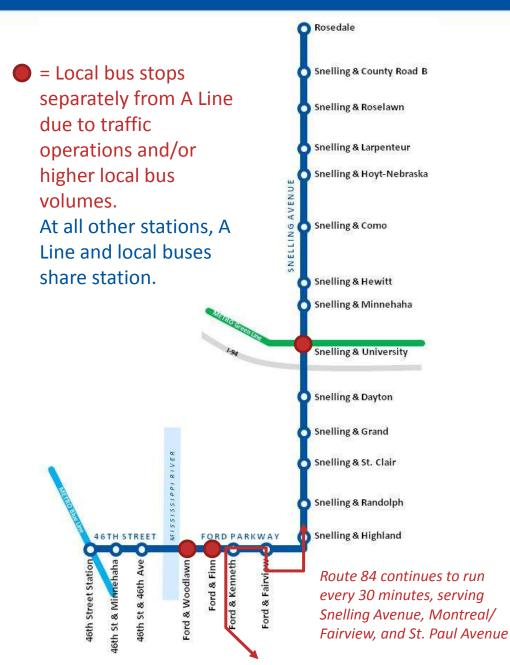
O

(Farside = after intersection)

- Less potential for red light delay
- Works better with transit signal priority
- Safer for pedestrians



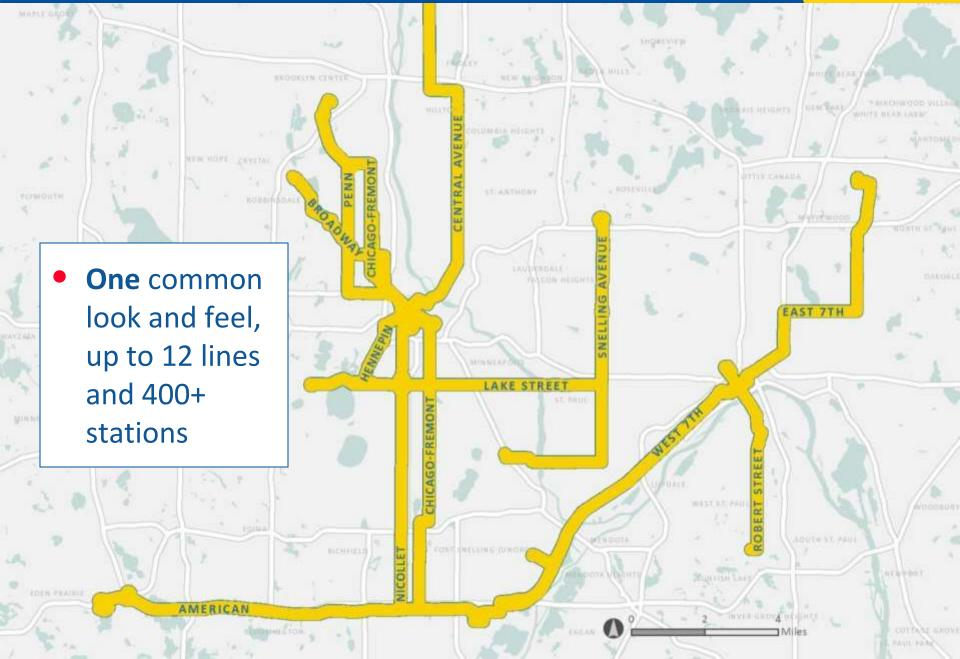
What about other local bus service?



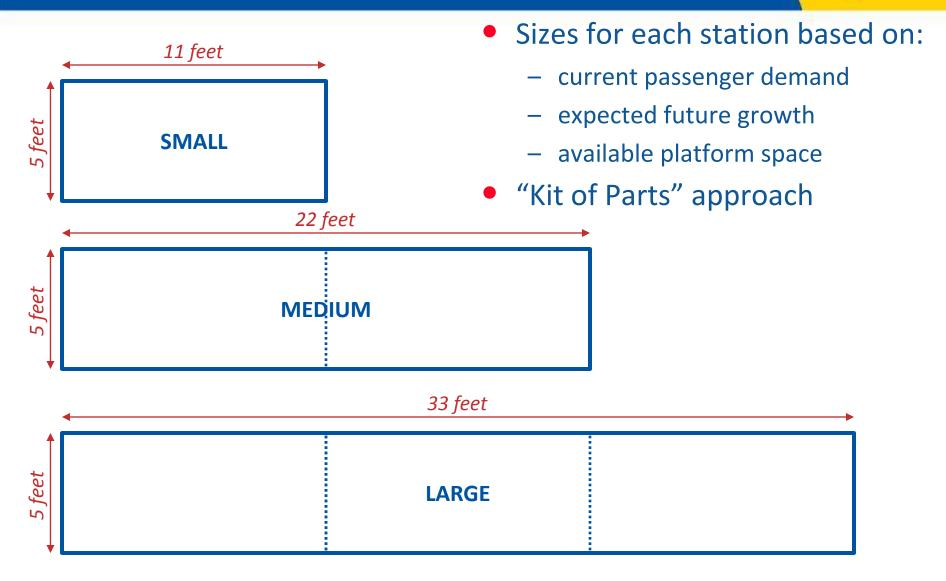


Shelter Design

Ð



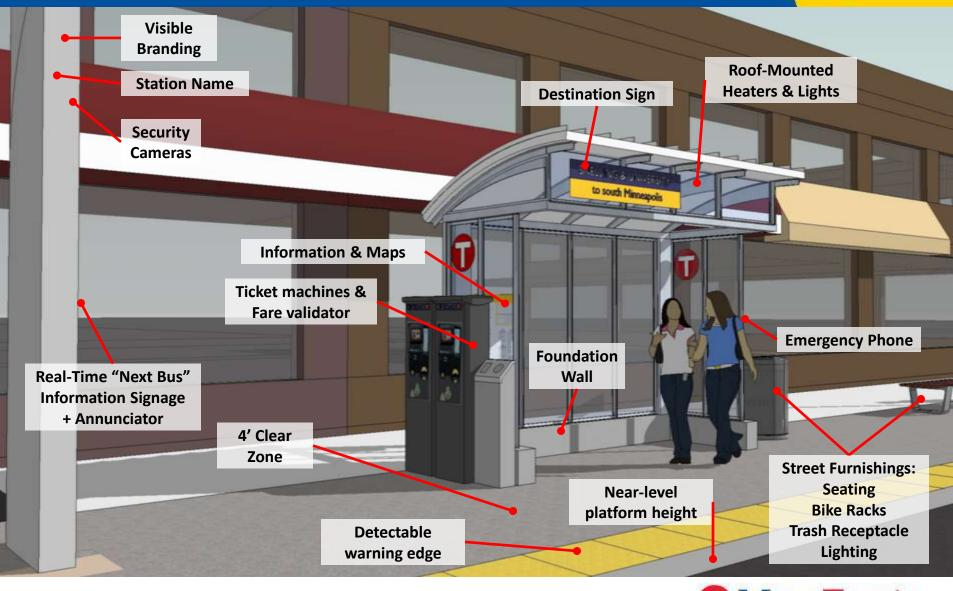
Shelter footprint sizes





Small Shelter





Metro Transit a service of the Metropolitan Council

Medium Shelter



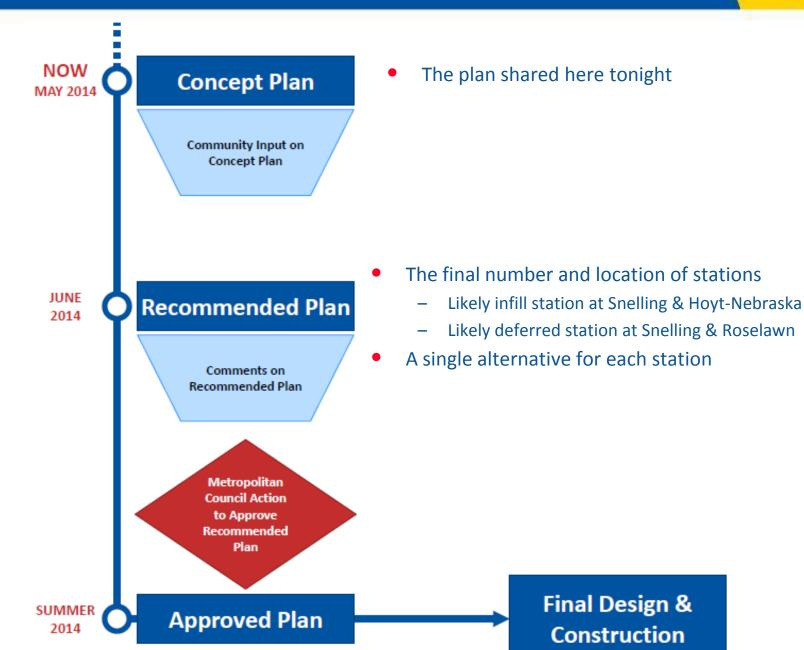


Large Shelter





Concept Plan to Recommended Plan





- April-June 2014: Public outreach & comment on concept plan
 - Submit comments in writing at an open house
 - Submit comments via email by May 30 to brtprojects@metrotransit.org
- June 2014: Comments compiled to inform recommended plan development
- Summer 2014: Met Council action to approve recommended plan

