

ANOKA

# May 15, 2013 Community Advisory Committee Meeting #1







#### Project Overview

- Arterial BRT Concept Background
- Snelling Corridor Plan
- Funding & Schedule
- Stakeholder Engagement
- Arterial BRT System Branding



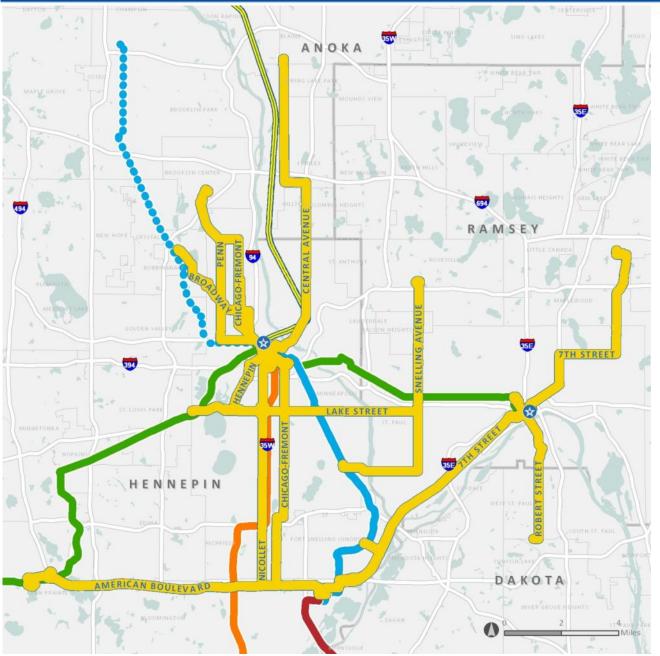


**Arterial BRT** 

# **CONCEPT BACKGROUND**



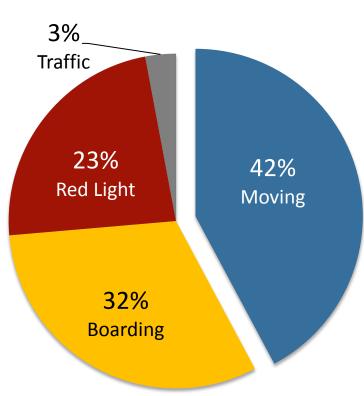
## **12 corridors studied for arterial BRT**




- Arterial Transitway
   Corridors Study
   completed
   April 2012
- Developed arterial BRT concept
- Prioritized
   corridors for near term
   implementation
  - Snelling(2015 launch)
  - West 7th
     (2016 launch)
     MetroTransit
     a service of the Metropolitan Council

Slow transit speeds

 caused by significant
 signal and boarding
 delay



#### Lack of attractive, easily identified facilities





Based on Route 18 NB observation, American Blvd to 5th/Nicollet

T

Enhance efficiency, speed, reliability, customer experience, and transit market competitiveness

Faster transit service with less waiting

Identifiable, highamenity transitway stations



Ð

#### Faster service with less waiting

- Limited stop service
- + More frequent service
- + Off-board fare payment
- + All-door boarding
- + Geometry changes
- + Signal timing & priority

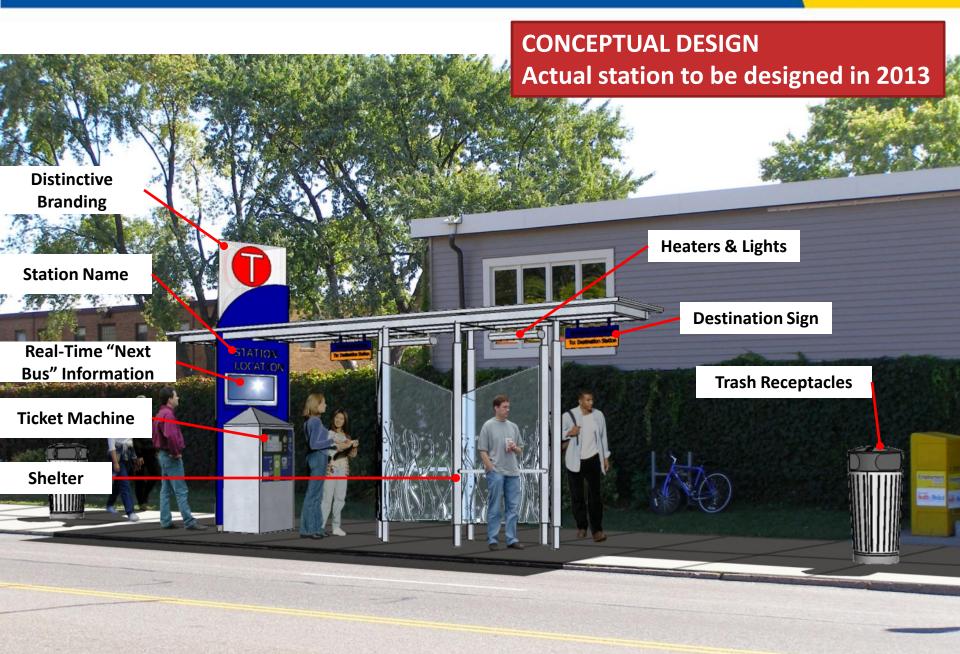
Does NOT include:

- Dedicated lanes
- Extensive ROW

acquisition



#### Identifiable, high-amenity transitway stations





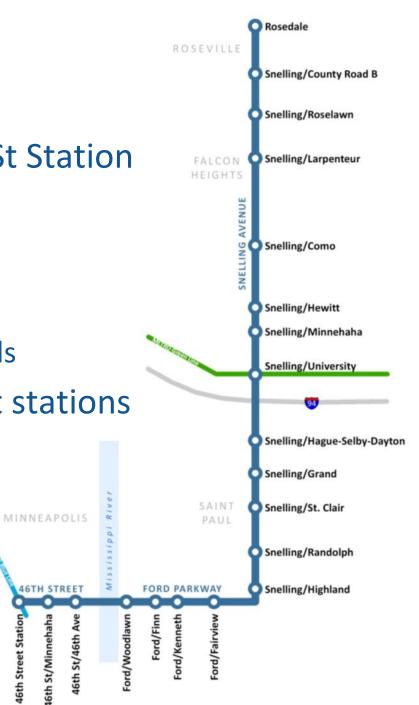
Arterial Bus Rapid Transit

# **SNELLING AVENUE CORRIDOR CONCEPT**

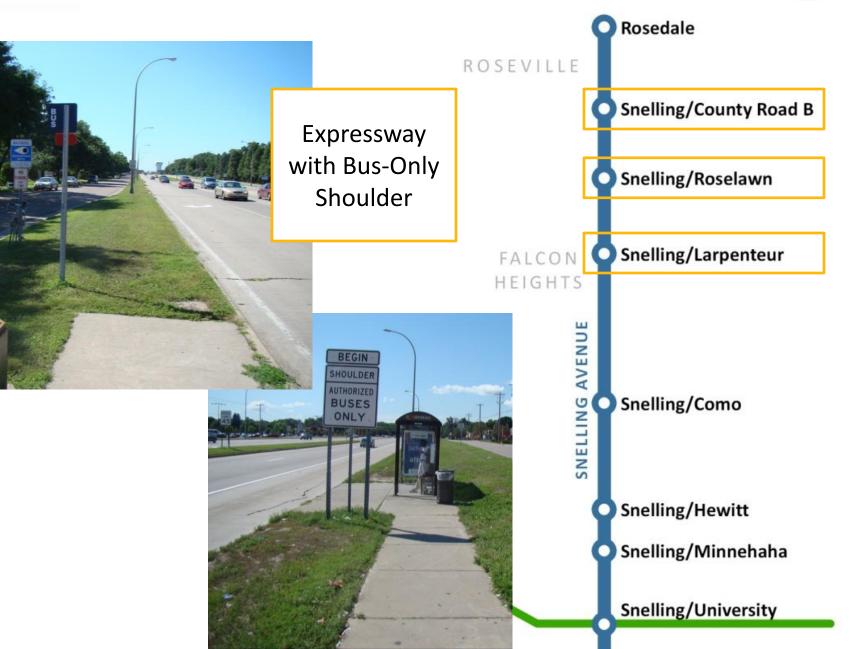


## **Snelling Avenue BRT**

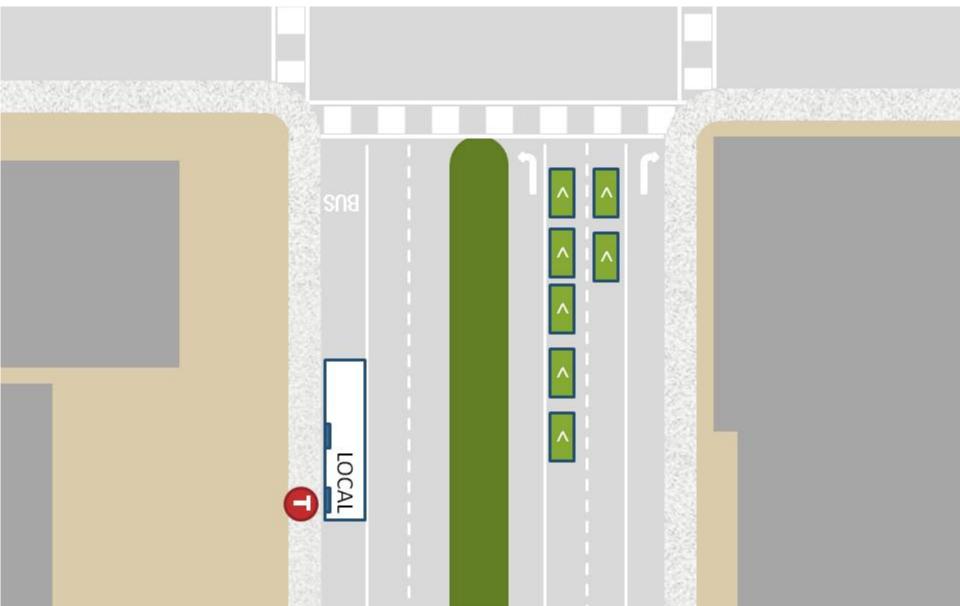
- 9.7 miles, Rosedale to 46th St Station
- 20 stations, every ½ mile
  - Transit connections
  - Existing ridership
  - Confirmed with neighborhoods
- 72% of existing customers at stations
- 97% of customers within 1 stop of a station
- 4,000 daily rides today, 8,700 daily rides by 2030 with arterial BRT



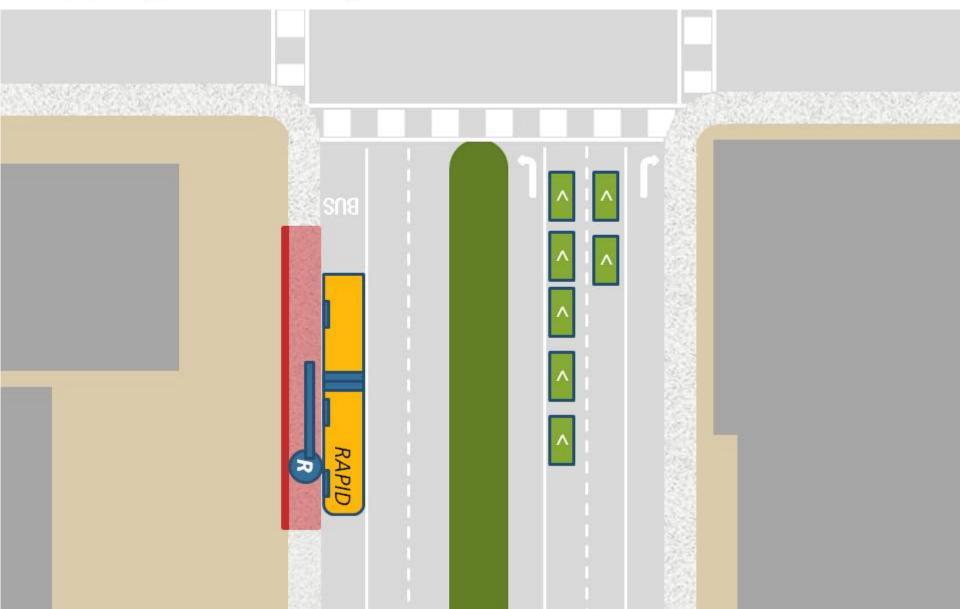
#### **Varying Station Contexts & Concepts**



# Typical Current Condition: Two-Lane Divided with Bus-Only Shoulder/RT Lane (e.g. Snelling/Larpenteur)




# Concept: Upgrade existing stop to curbside station, stopping in bus-only shoulder











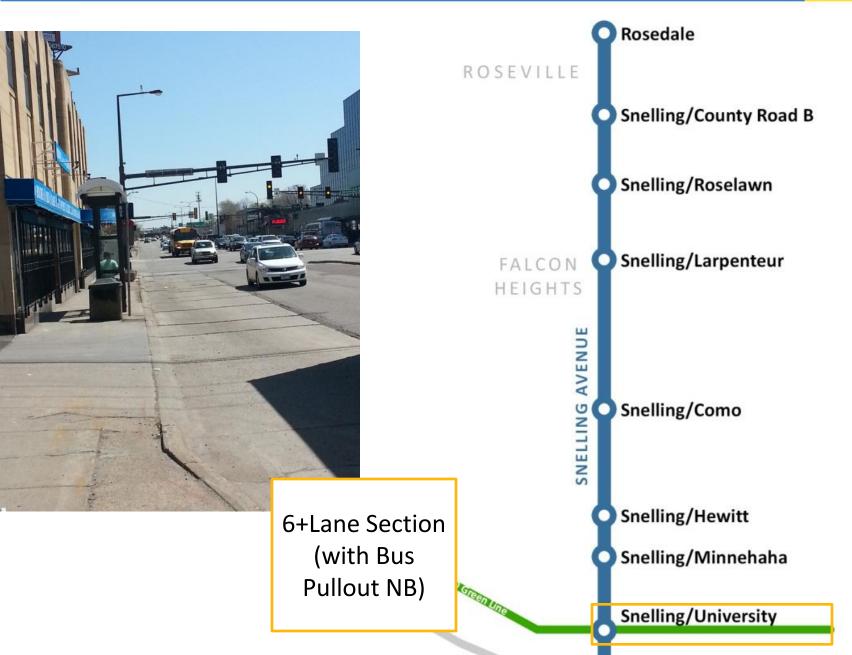
# Typical current condition With parking



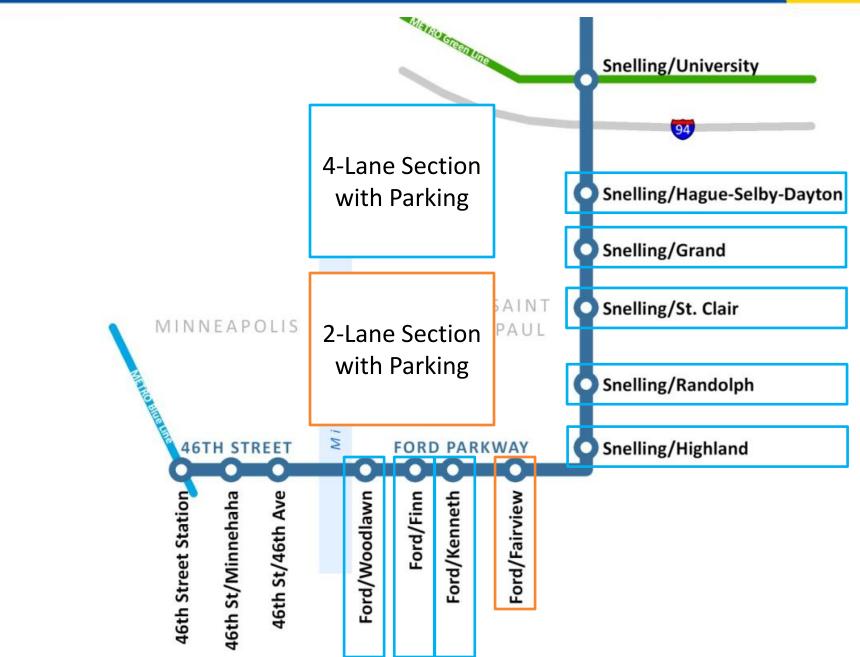
## Concept: Farside Bumpout Station







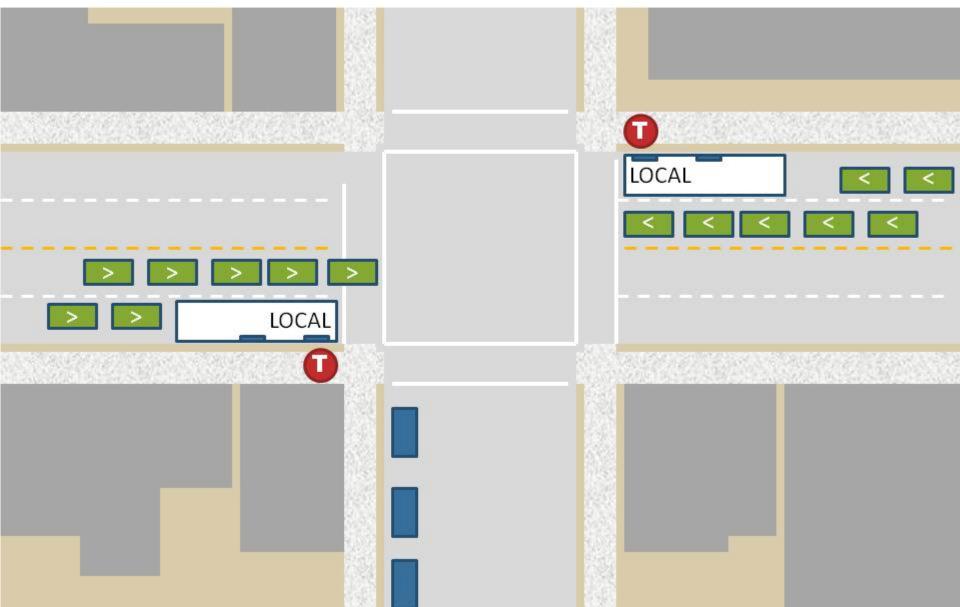






Ð

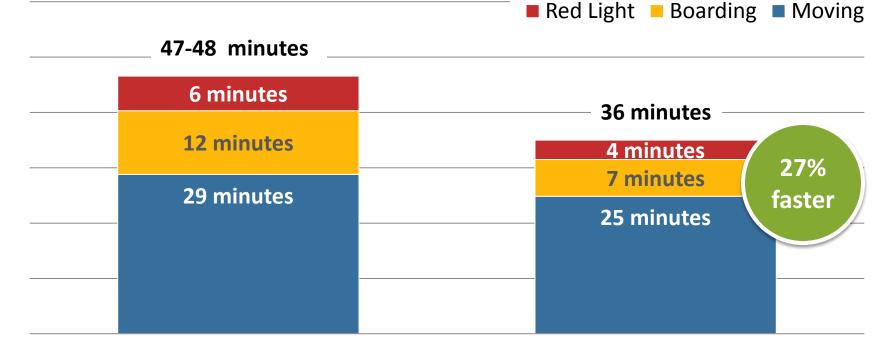
# Typical Current Condition NO Parking in Curb Lane (ex. 46th Street)



## Concept: Farside Curbside Station



#### **Estimated Travel Time Savings**



#### **Current Local Route**

#### **Arterial BRT**



a service of the Metropolitan Council

## **Snelling BRT Project Costs & Funding**

- Total Project Cost: \$25 million
  - 50% stations & technology
  - 25% vehicles
  - 10% TSP
  - 15% design & soft costs
- \$15 million identified to date
  - \$6 million MnDOT TH Bonds
  - \$6 million Federal CMAQ, formula
  - \$3 million Council funds
- Seeking \$10 million TIGER V grant



	2013			2014				2015				
Planning & Pre-design												
Concept Design												
Final Design												
Construction, Installation & Testing												
Open for Service												

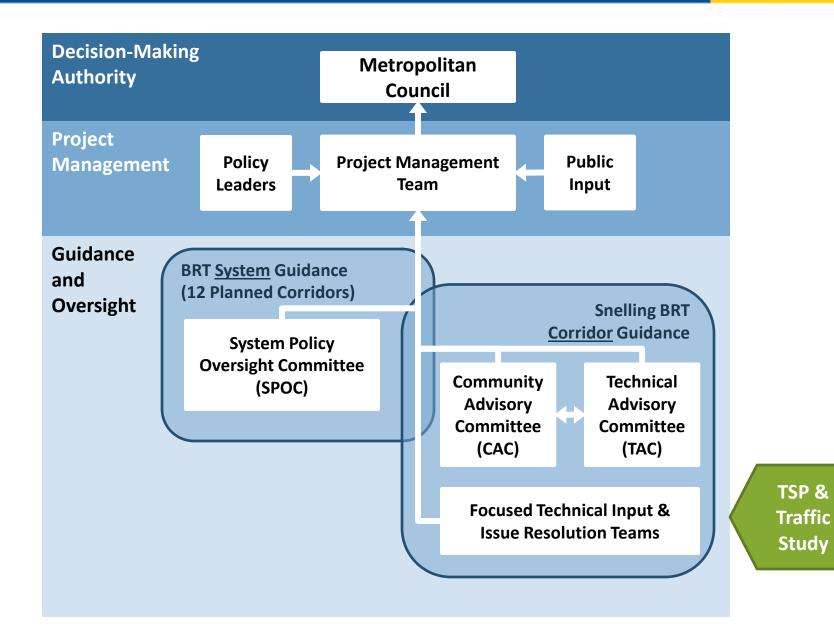


#### Potential system build-out

	2012	2013	2014	20	2015		2016		2017		018
Snelling Avenue	Advan Planni		Final C Design	Construction & Testing	OPEN						
West 7th Street		Adva Planı		-		struction Testing	OPEN				
Penn Avenue					Concept Design	Final Design		ruction esting	OPEN		
Chicago- Fremont					Advanc Planni		ncept esign	Final Design		ruction esting	OPEN
Fifth Line							Advance Plannin			Final Design	Const
Sixth Line									Advan Plann		Concept Design
											Advar Planr
											5

#### **Snelling BRT Oversight Structure**

Ð



#### **Snelling BRT Schedule**

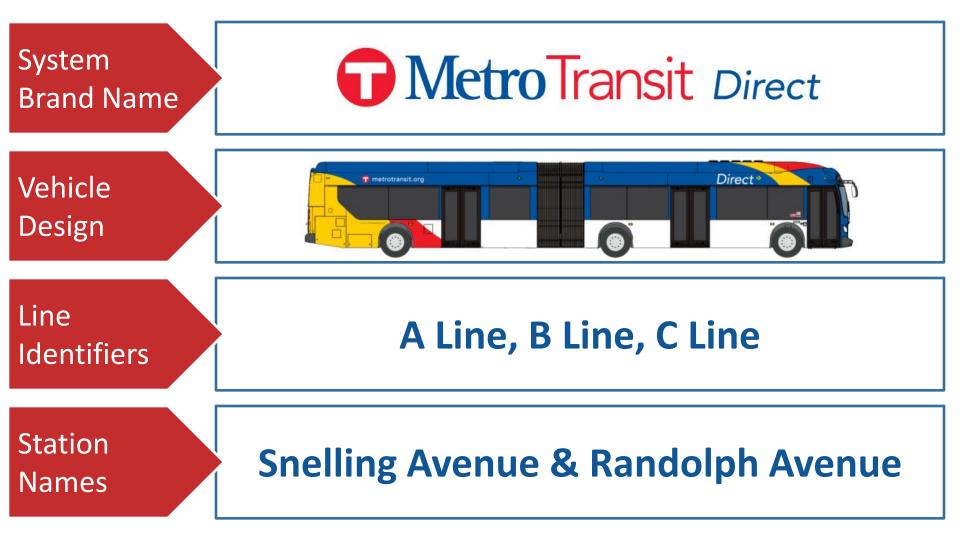
	2013			2014				2015					
Planning & Pre-design													
Concept Design													
Final Design													
Construction, Installation & Testing													
Open for Service													
ТАС		MONTHLY											
CAC											ur meetin hterest wo		
SPOC													
Public Open Houses													



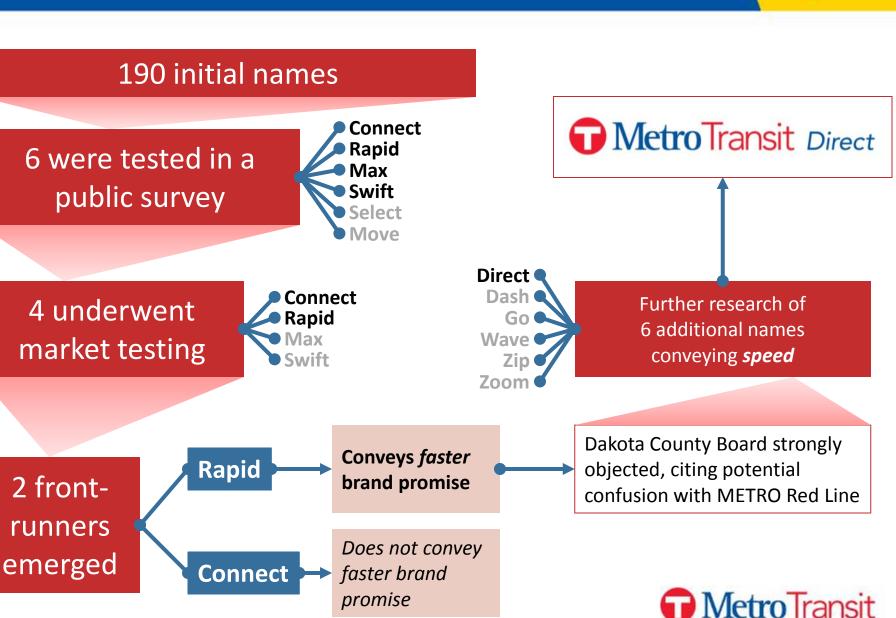
Arterial Bus Rapid Transit

# **BRAND ELEMENTS**










a service of the Metropolitan Council


## **Family of Vehicles**



#### METRO (Highway BRT)



#### Metro Transit Direct (Arterial BRT)



#### Metro Transit Standard Bus

