

## Better. Faster. Coming soon.

# **Arterial Bus Rapid Transit**

#### **IMPROVING TRANSIT ON HIGH-TRAFFIC ROUTES**

In 2012, Metro Transit completed a study of ways to improve speed and customer experience on 12 of its highest-ridership bus routes.

These are lines where transit demand is high, but streets aren't wide enough to accommodate light rail or a dedicated lane for buses.

Transit speeds on these routes are slowed down by frequent stops and red lights. And customer waiting facilities are limited.

Arterial bus rapid transit, or BRT, is a package of transit enhancements that adds up to a faster trip and an improved experience on Metro Transit's busiest bus routes.

BRT would be up to 24 percent faster than local **bus** service – without making major changes to the street.

#### **NEXT STOP: Penn Avenue Corridor**

Metro Transit is currently partnering with Hennepin County to develop concept plans for arterial BRT from Brooklyn Center to downtown Minneapolis via Penn Avenue.

#### FOR MORE INFORMATION

Katie Roth, Project Manager **Metro Transit BRT/Small Starts Project Office** BRTProjects@metrotransit.org metrotransit.org/arterial-study

#### Where will arterial BRT be built first?

After the A Line opens on Snelling & Ford in late 2015. one additional line is planned to open each year as the system is built out.



A Line (Snelling/Ford) **DESIGN** 

**B Line** (West 7th Street) **DESIGN** 

C Line (Penn Avenue) **PLANNING** 

A Line (Snelling/Ford) **CONSTRUCTION & OPEN** 

TO BROOKLYN

PARK

**PRELIMINARY** Concept Plan Version 1.3

Updated August 27, 2014

**B Line** (West 7th Street) **DESIGN** 

C Line (Penn Avenue) **PLANNING & DESIGN** 

D Line (TBD) **PLANNING** 

A Line (Snelling/Ford) **OPEN FOR SERVICE** 

2016

7th Street Garage

8th & Hennepin

8th & Nicollet

TO EDEN PRAIRIE

**B Line** (West 7th Street) **CONSTRUCTION & OPEN** 

C Line (Penn Avenue) **DESIGN** 

D Line (TBD) **DESIGN** 

E Line (TBD) **PLANNING** 

A Line (Snelling/Ford) **OPEN FOR SERVICE** 

TO SAINT PAUL

& Ist/Hennepin

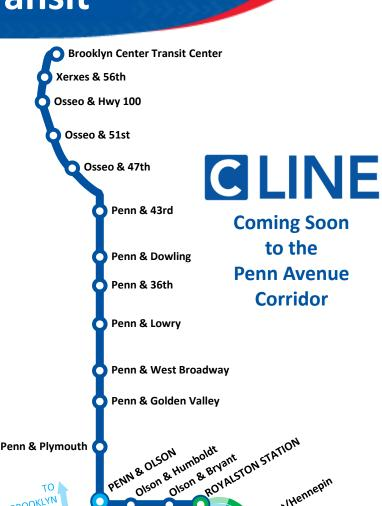
7th & Nicollet

**B Line** (West 7th Street) **OPEN FOR SERVICE** 

C Line (Penn Avenue) CONSTRUCTION & OPEN

D Line (TBD) **DESIGN** 

E Line (TBD) **DESIGN** 




Olson & Bryant

# Limited Stops, More Frequent Service

The C Line would be the primary service in the corridor, with increased service on nights & weekends.

Local bus would continue to run at a reduced frequency to serve local trips & off-corridor branches.



### >> More Green Time with Signal Priority

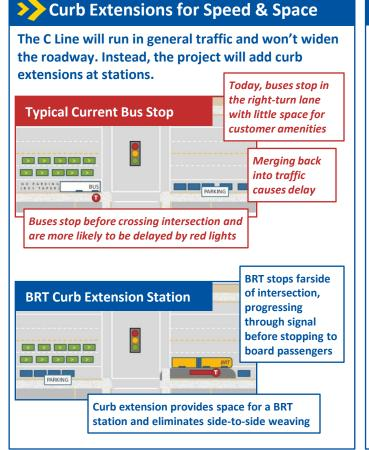
During rush hours today, local buses spend about 25% of their scheduled time stopped at red lights. With transit signal priority buses can "ask" traffic signals for early or extended green lights to keep moving. Traffic lights will determine whether to give BRT the extra green time.



### What makes Bus Rapid Transit different?

The **C Line** won't have a dedicated lane for buses. Everything else about the lines will be designed for faster travel speeds & enhanced customer comfort.





### Neighborhood-Scale Stations with Amenities

Stations will be equipped with more amenities for a safe and comfortable customer experience, similar to light rail. Standard features include heat, lighting, security cameras and phone, real-time bus arrival information, trash receptacles, and printed maps.

